

peak

range

erosion

topography

plate boundary

Machu Picchu

Mount Kilimanjaro the highest point of a mountain

a group of mountains connected by high ground

the process of something being worn down or destroyed over time

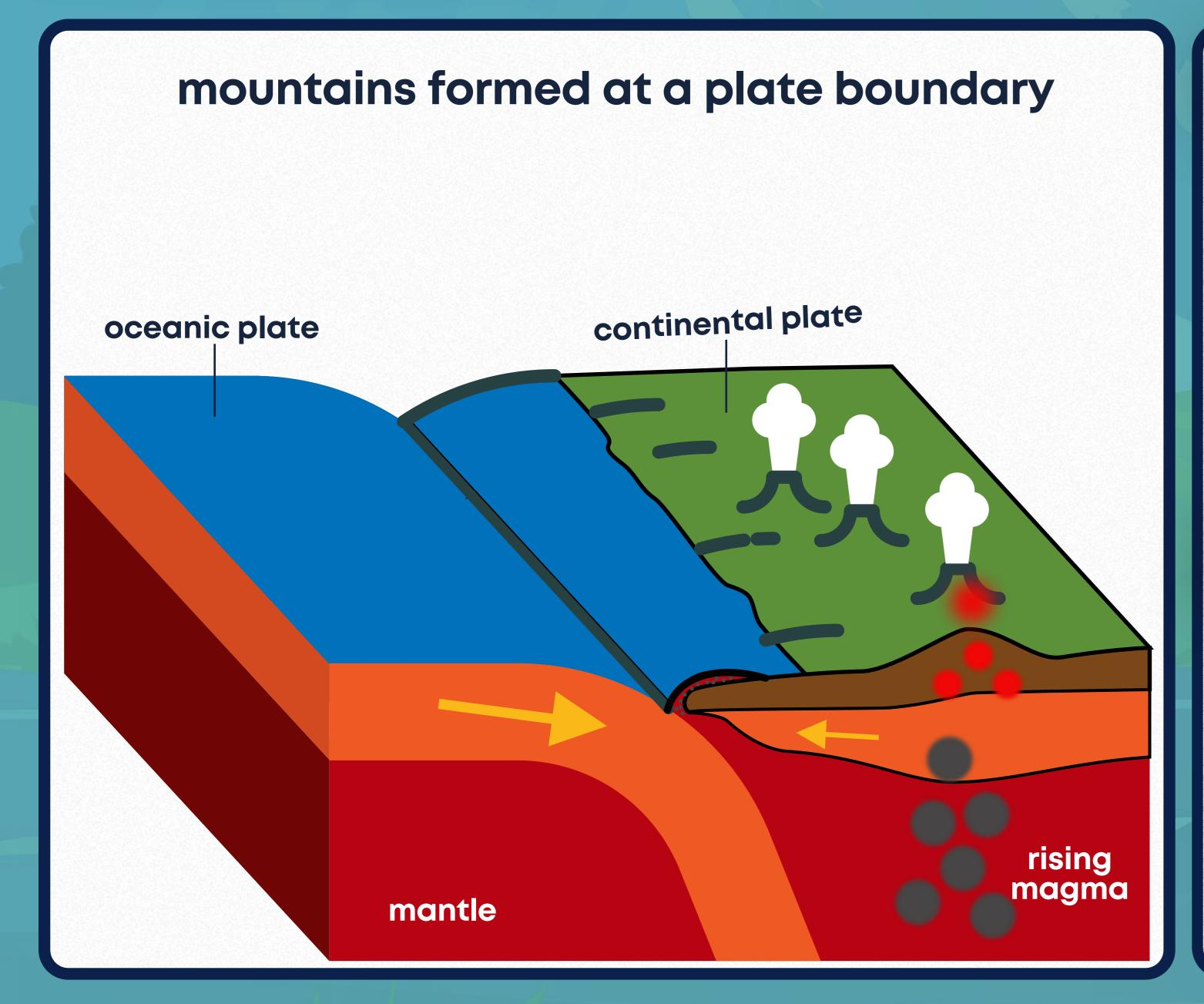
the **study of the surface of the earth**: topography can look at the shape of the land, hills, mountains, valleys, rivers etc

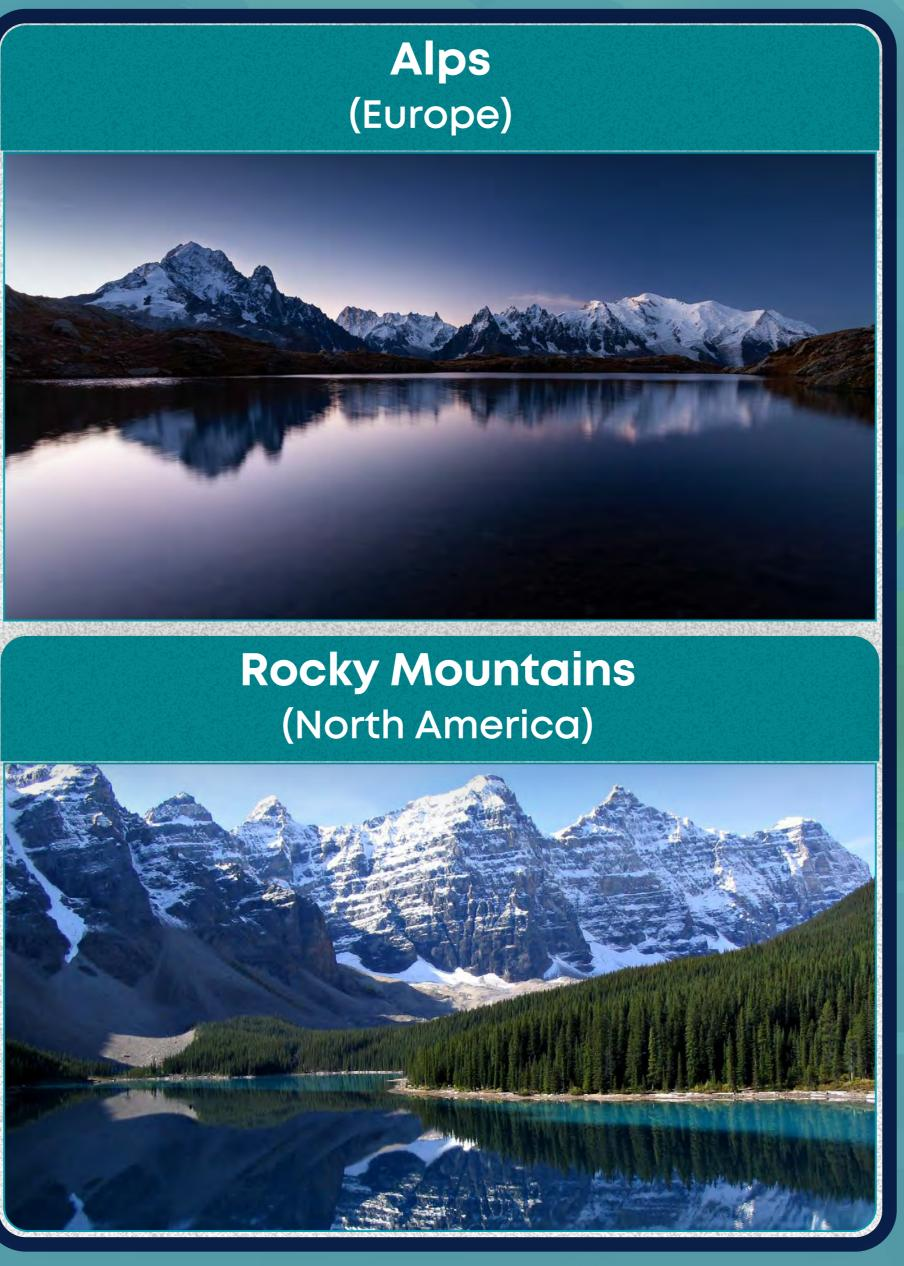
scientists believe the earth's crust is split into plates, and where these plates meet (at a plate boundary) there can be mountain ranges formed

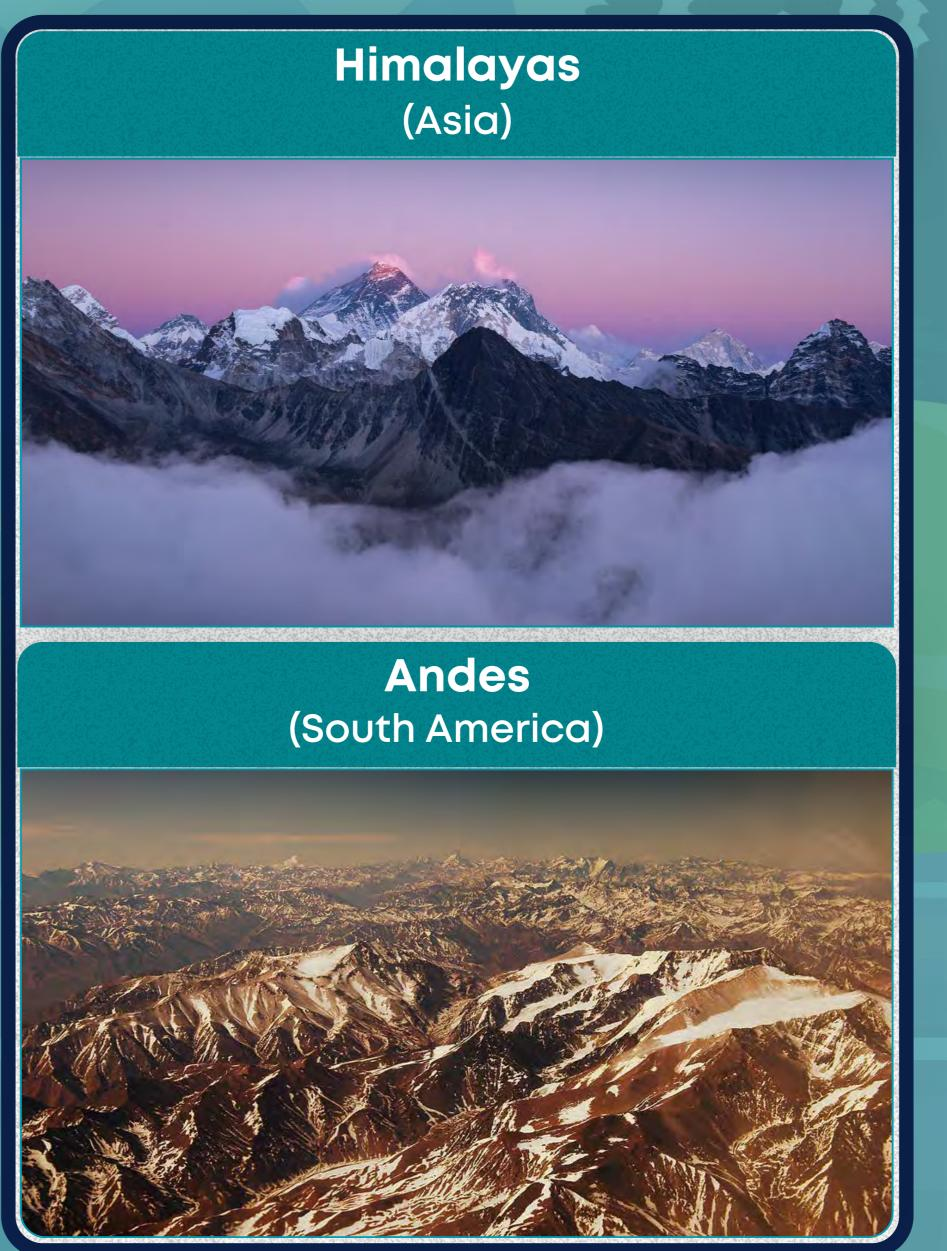
a famous Inca city built on top of a mountain in the Andes

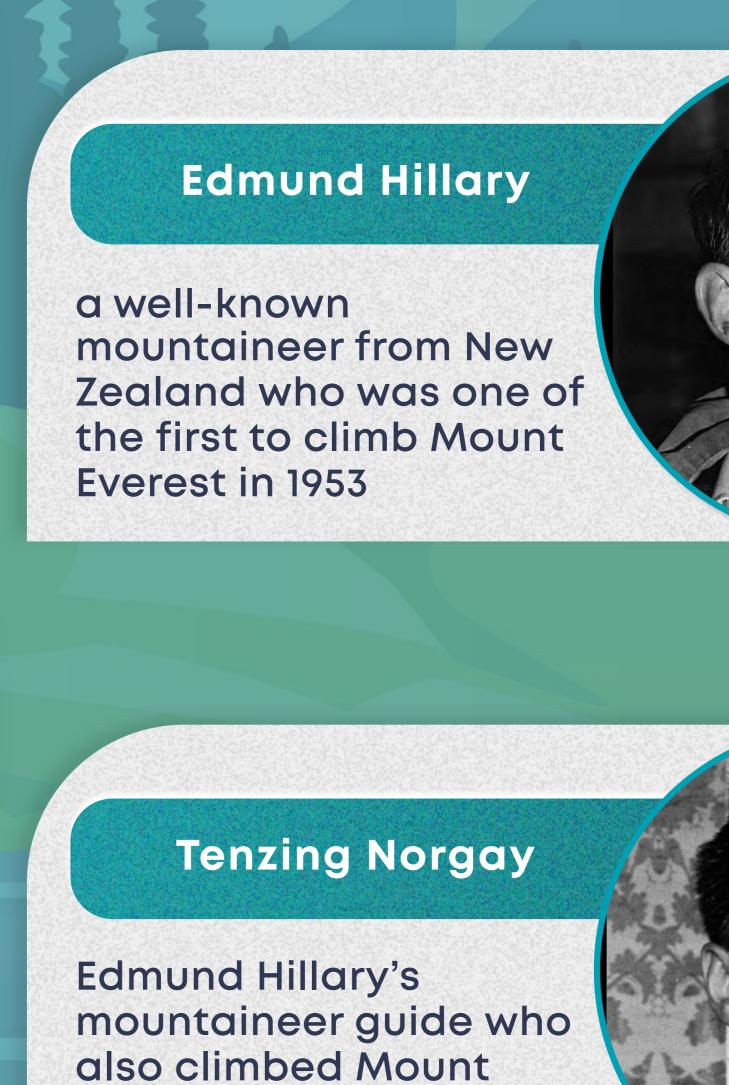
the tallest mountain in Africa











Everest in 1953